

2,3

Martyrs Shrine Visitor Center Municipality: Town of Glen Photo Da 4/8/2021

42.92581 -74.30717 County: Montgomery

VIEWPOINT 35



Shrine Road, HolyTown of Glen2,3,44/8/202142.92302MontgomeryMountain Buddha-74.30074Land

VIEWPOINT 36



Facility Photolog: Attachment 3

Mill Point Solar I Town of Glen NY

Sheet 12 of 33



VIEWPOINT 37 Sela Ν Municipality: LSZ: Photo Date: Lat/Long County: Location: Montgomery Town of Glen 1,3 **Egelston Road** 4/8/2021 42.90241 -74.32310

VIEWPOINT 38

				t	
Location:	Municipality:	LSZ:	W Photo Date:	Lat/Long	County:
Egelston Road	Town of Glen	1,3	4/8/2021	42.90719 -74.31596	Montgomery

VIEWPOINT 39



			••			
Location:	Municipality:	LSZ:	Photo Date:	Lat/Long	County:	
State Highway 5S, Kateri Tekakwitha Historical Marker, State Bike Route 5	Town of Glen	2,3,4	4/8/2021	42.92797 -74.30406	Montgomery	

Facility Photolog: Attachment 3 Mill Point Solar I

Town of Glen NY

Sheet 13 of 33





Location:	Municipality:	LSZ:	Photo Date:	Lat/Long	County:
Auriesville Road	Town of Glen	1,4	4/8/2021	42.91211 -74.32914	Montgomery

VIEWPOINT 41



VIEWPOINT 42



Facility Photolog: Attachment 3

Mill Point Solar I Town of Glen NY

Sheet 14 of 33



VIEWPOINT 43					
Acted MIL			A STATE OF STATE OF STATE	and a set of the set o	- Versien
		Contraction of the second			Simerica a una base
		W	NW		
Location:	Municipality:	LSZ:	Photo Date:	Lat/Long	County:
State Highway 30A	Town of Glen	1,3	4/8/2021	42.89916 -74.34653	Montgomery



VIEWPOINT 45




Facility Photolog: Attachment 3 Mill Point Solar I

Town of Glen NY

Sheet 15 of 33



-74.35566



VIEWPOINT 47



VIEWPOINT 48



		ININE			
Location:	Municipality:	LSZ:	Photo Date:	Lat/Long	County:
Fancher Road	Town of Glen	1,3,4	4/8/2021	42.86788 -74.37379	Montgomery

Facility Photolog: Attachment 3

Mill Point Solar I Town of Glen NY

Sheet 16 of 33



VIEWPOINT 49					
			N		
Location:	Municipality:	LSZ:	Photo Date:	Lat/Long	County:
Carron Lane, Rural Grove State Forest	Town of Charleston	2	4/8/2021	42.85855 -74.38234	Montgomery

		E	NE		
Location:	Municipality:	LSZ:	Photo Date:	Lat/Long	County:
State Highway 30A	Town of Glen	3,4	4/8/2021	42.92187 -74.36064	Montgomery

VIEWPOINT 51



Facility Photolog: Attachment 3 Mill Point Solar I

Town of Glen NY

Sheet 17 of 33





SSE

Location:	Municipality:	LSZ:	Photo Date:	Lat/Long	County:
Prospect Street, State Bike Route 5	Town of Glen, Village of Fultonville	3	4/8/2021	42.94643 -74.37193	Montgomery

VIEWPOINT 53



VIEWPOINT 54



Location:	Municipality:	LSZ:	Photo Date:	Lat/Long	County:
Kelly Ave	Town of Glen	2,4	4/8/2021	42.94473 -74.38069	Montgomery

Facility Photolog: Attachment 3 Mill Point Solar I

Town of Glen NY

Sheet 18 of 33





SW

Location:	Municipality:	LSZ:	Photo Date:	Lat/Long	County:
Montgomery Street	Town of Glen, Village of Fultonville	3	4/8/2021	42.94811 -74.37000	Montgomery

VIEWPOINT 56



Location:	Municipality:	LSZ:	Photo Date:	Lat/Long	County:
Washington Street, Fultonville Village Park	Town of Glen, Village of Fultonville	3	4/8/2021	42.94792 -74.36745	Montgomery

VIEWPOINT 57



Facility Photolog: Attachment 3

Mill Point Solar I Town of Glen NY

Sheet 19 of 33




VIEWPOINT 58 Image: Signa start Road Image: Nuncipality: LSZ: Photo Date: Lat/Long County: Boshart Road Town of Mohawk 1,3 4/8/2021 42.96909 Montgomery

VIEWPOINT 59



VIEWPOINT 60



Facility Photolog: Attachment 3 Mill Point Solar I Town of Glen NY

Sheet 20 of 33



VIEWPOINT 61					
				<u>1</u>	
		S	SW		
Location:	Municipality:	LSZ:	Photo Date:	Lat/Long	County:
State Highway 5S Rest Area, Revolutionary Trail Scenic Byway	Town of Mohawk	1	4/8/2021	42.94496 -74.32002	Montgomery
VIEWPOINT 62					
				A Contraction of the second se	
			SW	A	
Location:	Municipality:	LSZ:	Photo Date:	Lat/Long	County:
Riverside Drive	Town of Glen	2,3	4/15/2022	42.93625 -74.33438	Montgomery



Facility Photolog: Attachment 3 Mill Point Solar I

Town of Glen NY

Sheet 21 of 33





Location:	Municipality:	LSZ:	Photo Date:	Lat/Long	County:
Schoharie Crossing State Historic Site, Schoharie Creek, & Site Of Old Fort Hunter	Town of Florida	5	4/15/2022	42.93939 -74.28225	Montgomery

VIEWPOINT 65



Looution	manopanty		There butch	Lactong	oountyr
Locke E12 Near Mohawk River/Barge Boat Launch	Town of Mohawk	5	4/15/2022	42.94550 -74.28965	Montgomery

VIEWPOINT 66



Facility Photolog: Attachment 3

Mill Point Solar I Town of Glen NY

Sheet 22 of 33



VIEWPOINT 67			s		
Location:	Municipality:	LSZ:	Photo Date:	Lat/Long	County:
Hamlet of Auriesville, Auriesville Road	Town of Glen	3	4/15/2022	42.92955 -74.31603	Montgomery

	A SUMA				
		N	NW		
Location:	Municipality:	LSZ:	Photo Date:	Lat/Long	County:
Ingersoll Road	Town of Glen	1	4/15/2022	42.91920 -74.33484	Montgomery

VIEWPOINT 69



Facility Photolog: Attachment 3 Mill Point Solar I

Town of Glen NY

Sheet 23 of 33





		•			
Location:	Municipality:	LSZ:	Photo Date:	Lat/Long	County:
Ingersoll Road	Town of Glen	3,4	4/15/2022	42.91846 -74.33869	Montgomery
				-14.33009	

VIEWPOINT 71

		N	NW		
Location:	Municipality:	LSZ:	Photo Date:	Lat/Long	County:
Ingersoll Road	Town of Glen	1	4/15/2022	42.91966 -74.33271	Montgomery

VIEWPOINT 72



Facility Photolog: Attachment 3 Mill Point Solar I

Town of Glen NY

Sheet 24 of 33



VIEWPOINT 73					
			SW		
Location:	Municipality:	LSZ:	Photo Date:	Lat/Long	County:
Ingersoll Road, Auries Creek	Town of Glen	2,4	4/15/2022	42.93012 -74.31918	Montgomery



VIEWPOINT 75



Facility Photolog: Attachment 3

Mill Point Solar I Town of Glen NY

Sheet 25 of 33





	W3W									
Location:	Municipality:	LSZ:	Photo Date:	Lat/Long	County:					
Maple Ave	Town of Glen	1	4/15/2022	42.93592	Montgomery					
				-74.35479						

VIEWPOINT 77

			NW		
Location:	Municipality:	LSZ:	Photo Date:	Lat/Long	County:
Maple Ave	Town of Glen	1	4/15/2022	42.93014 -74.36207	Montgomery

VIEWPOINT 78



Facility Photolog: Attachment 3

Mill Point Solar I Town of Glen NY

Sheet 26 of 33





VIEWPOINT 80



VIEWPOINT 81



Facility Photolog: Attachment 3 Mill Point Solar I

Town of Glen NY

Sheet 27 of 33





-74.33391

VIEWPOINT 83



VIEWPOINT 84



Facility Photolog: Attachment 3

Mill Point Solar I Town of Glen NY

Sheet 28 of 33





4/15/2022

4/15/2022

42.88791

42.94771 -74.38107

1

VIEWPOINT 86

Brumley Road



Erie Canalway Trail, Town of Glen 3,4 State Recreational Area, (C7P) Snowmobile Trail,

Town of Root

VIEWPOINT 87



Facility Photolog: Attachment 3

Mill Point Solar I Town of Glen NY

Sheet 29 of 33



Montgomery

Montgomery



			E		
Location:	Municipality:	LSZ:	Photo Date:	Lat/Long	County:
W Main Street, Revolutionary Trail Scenic Byway	Village of Fonda, Town of Mohawk	3	4/15/2022	42.95453 -74.37503	Montgomery

Facility Photolog: Attachment 3

Mill Point Solar I Town of Glen NY

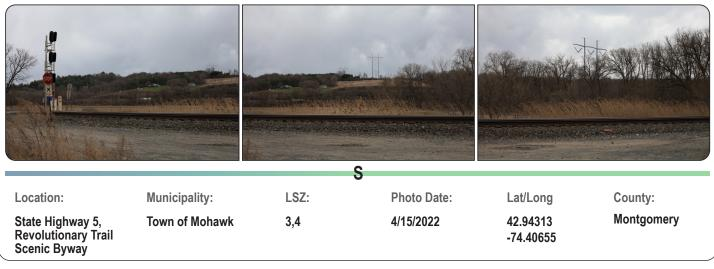
Sheet 30 of 33



VIEWPOINT 91					
Location:	Municipality:	LSZ:	NE Photo Date:	Lat/Long	County:
Fonda Little League Park	Village of Fonda, Town of Mohawk	2,3,4	4/15/2022	42.96148 -74.39621	Montgomery



VIEWPOINT 93




Facility Photolog: Attachment 3

Mill Point Solar I Town of Glen NY

Sheet 31 of 33





Location:	Municipality:	LSZ:	Photo Date:	Lat/Long	County:
Saint Kateri National Shrine and Historic Site, Tekakwitha Friary	Town of Mohawk	2,3,4	4/15/2022	42.95134 -74.39235	Montgomery

VIEWPOINT 95



VIEWPOINT 96



Facility Photolog: Attachment 3

Mill Point Solar I Town of Glen NY

Sheet 32 of 33





Location:	Municipality:	LSZ:	Photo Date:	Lat/Long	County:				
Van Epps Road, Existing Van Epps & Mohawk View Solar Farm	Town of Glen	1,3,4	4/14/2023	42.93711 -74.37485	Montgomery				

VIEWPOINT 98

WSW							
Location:	Municipality:	LSZ:	Photo Date:	Lat/Long	County:		
Van Epps Road,	Town of Glen	1,3,4	4/14/2023	42.93450	Montgomery		

Van Epps Road, Existing Van Epps & Mohawk View Solar Farm

Town of Glen

Montgomery

-74.37762

Facility Photolog: Attachment 3 Mill Point Solar I Town of Glen NY



Sheet 33 of 33

Mill Point Solar I Project Visual Impact Assessment

Attachment 3

Photo-Simulations and Line of Sight Profiles